
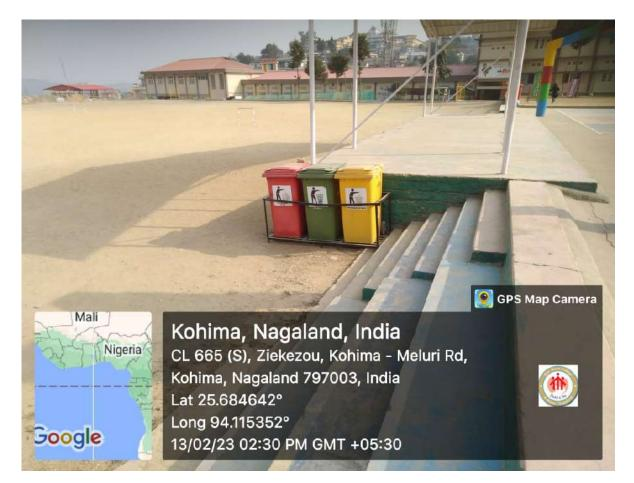
Solid Waste Management



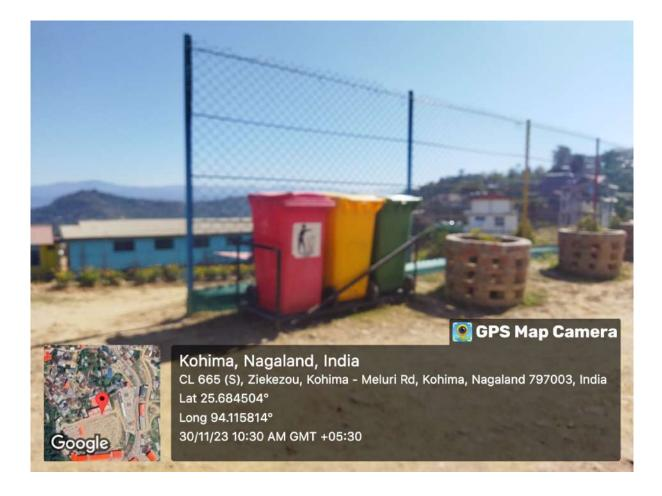














 Mai

 Ngeria

 Kotima, Nagaland 797003, India


 La 25,684642°

 Long 94.115352°

 Jol/2/23 02:28 PM GMT +05:30



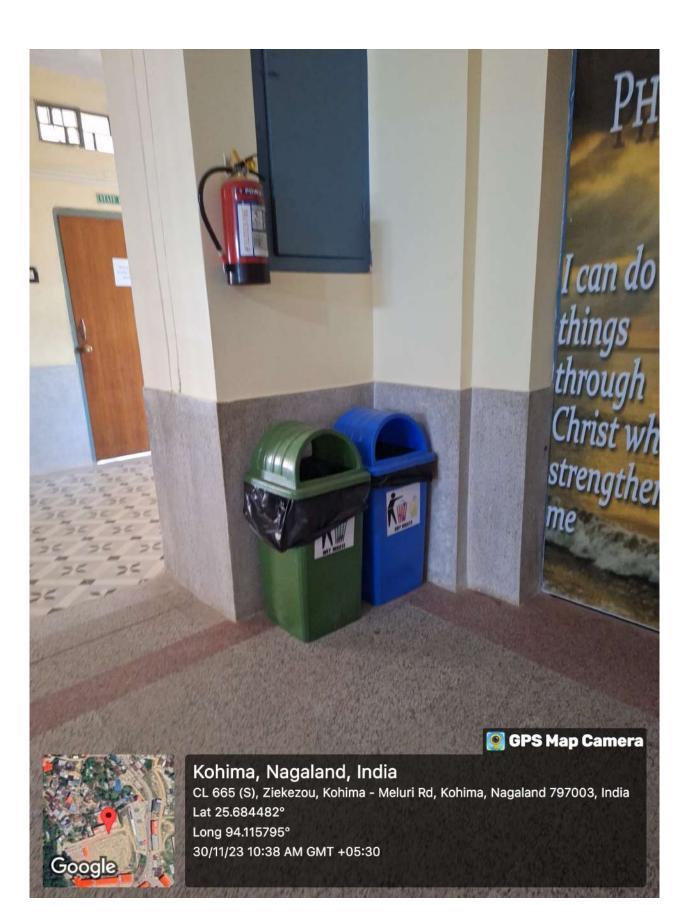


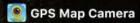














Kohima, Nagaland, India CL 665 (S), Ziekezou, Kohima - Meluri Rd, Kohima, Nagaland 797003, India Lat 25.684642° Long 94.115352° 13/02/23 02:28 PM GMT +05:30







1111

Mali

Google

Nigeria

GPS Map Camera


Kohima, Nagaland, India CL 665 (S), Ziekezou, Kohima - Meluri Rd, Kohima, Nagaland 797003, India Lat 25.684642° Long 94.115352° 13/02/23 02:27 PM GMT +05:30




💽 GPS Map Camera

Kohima, Nagaland, India M4M8+8MM, Kohima, Nagaland 797003, India Lat 25.683476° Long 94.11661° 30/11/23 10:20 AM GMT +05:30

Google



Liquid Waste Management



💽 GPS Map Camera



Kohima, Nagaland, India CL 665 (S), Ziekezou, Kohima - Meluri Rd, Kohima, Nagaland 797003, India Lat 25.684536° Long 94.11561° 30/11/23 10:37 AM GMT +05:30



Kohima, Nagaland, India CL 665 (S), Ziekezou, Kohima - Meluri Rd, Kohima, Nagaland 797003, India Lat 25.684504° Long 94.115837° 30/11/23 10:37 AM GMT +05:30

💽 GPS Map Camera



E-waste Management





CL 665 (S), Ziekezou, Kohima - Meluri Rd, Kohima, Nagaland 797003, India Lat 25.684727° Long 94.11601° 22/03/24 12:13 PM GMT +05:30

